# LOST SETTLEMENTS IN THE UNITED KINGDOM



Manorial Title Register Limited
Historical Records
Manorial Records
Parish Records

Lost Settlements in the UK

	BEDFORSHIRE
	BERKSHIRE
	BUCKINGHAMSHIRE
	CAMBRIDGESHIRE
	CHESHIRE
	CUMBRIA
	DERBYSHIRE
	DEVON
	DORSET
	COUNTY DURHAM
	GLOUCESTERSHIRE
	HERTFORDSHIRE
	KENT
	LANCASHIRE
	LEICESTERSHIRE
	LINCOLNSHIRE
	MIDDLESEX
	NORFOLK
	NORTHAMPTONSHIRE
	NORTHUMBERLAND
	NOTTINGHAMSHIRE
	OXFORDSHIRE
	RUTLAND
	SHRPOSHIRE
	SOMERSET
	SUFFOLK
	SURREY
	SUSSEX
	WARWICKSHIRE
	WILSTSHIRE
•	WORCESTERSHIRE
	YORKSHIRE
SCO	OTLAND
	ABERDEENSHIRE
•	BERWICKSHIRE
	CAITHNESS
	EAST AYRESHIRE
	EAST LOTHIAN
	FIFE
	HIGHLAND
П	LANARKSHIRE

# **CONTENTS**

•	BEDFORSHIRE	Page 4 - 4
•	BERKSHIRE	Page 4 - 6
•	BUCKINGHAMSHIRE	Page 6 - 6
•	CAMBRIDGESHIRE	Page 7 - 7
•	CHESHIRE	Page 7 - 7
•	CUMBRIA	Page 7 - 7
•	DERBYSHIRE	Page 8 - 8
•	DEVON	Page 8 - 8
•	DORSET	Page 8 - 8
•	COUNTY DURHAM	Page 9 - 9
•	GLOUCESTERSHIRE	Page 9 - 9
•	HEREFORDSHIRE	Page 9 - 9
•	HERTFORDSHIRE	Page 10 - 12
•	KENT	Page 12 - 13
•	LANCASHIRE	Page 13 - 13
•	LEICESTERSHIRE	Page 13 - 22
•	LINCOLNSHIRE	Page 22 - 24
•	MIDDLESEX	Page 25 - 25
•	NORFOLK	Page 25 - 25
•	NORTHAMPTONSHIRE	Page 25 - 29
•	NORTHUMBERLAND	Page 29 - 29
•	NOTTINGHAMSHIRE	Page 29 - 32
•	OXFORDSHIRE	Page 32 - 32
•	RUTLAND	Page 32 - 33
•	SHROPOSHIRE	Page 33 - 33
•	SOMERSET	Page 33 - 33
•	SUFFOLK	Page 33 - 34
•	SURREY	Page 34 - 34
•	SUSSEX	Page 34 - 35
•	WARWICKSHIRE	Page 36 - 36
•	WILSTSHIRE	Page 36 - 36
•	WORCESTERSHIRE	Page 36 - 36
•	YORKSHIRE	Page 37 - 37
SCC	DTLAND	
•	ABERDEENSHIRE	Page 38 - 38
•	BERWICKSHIRE	Page 38 - 38
•	CAITHNESS	Page 38 - 38
•	EAST AYRESHIRE	Page 38 - 38
•	EAST LOTHIAN	Page 39 - 39
•	FIFE	Page 39 - 39
•	HIGHLAND	Page 39 - 39
	LANARKSHIRE	Page 39 - 39

MORAY


- NA H-EILEANAN SIAR
- PEEBLESSHIRE
- PERTHSHIRE
- ROBURGHSHIRE

#### WALES

- ANGLESEY
- POWYS
- MONMOUTHSHIRE
- NEATH PORT TALBOT

#### NORTHERN IRELAND

■ ANTRIM







# **CONTENTS**

	NA H-EILEANAN SIAR	Page 39 - 39
•	PEEBLESSHIRE	Page 40 - 40
•	PERTHSHIRE	Page 40 - 40
•	ROXBURGHSHIRE	Page 40 - 40

#### WALES

	ANGLESEY	Page 41 - 41
•	POWYS	Page 41 - 41
•	MONMOUTHSHIRE	Page 41 - 41
	NEATH PORT TALBOT	Page 41 - 41

#### NORTHERN IRELAND

•	ANTRIM	Page 42 - 42
•	REFERENCES	Page 42 - 45
•	MANORIAL TITLES AVAILABLE	Page 46 -

This **list of lost settlements in the United Kingdom** includes deserted medieval villages (DMVs), shrunken villages, <u>abandoned villages</u> and other settlements known to have been lost, depopulated or significantly reduced in size over the centuries. There are estimated to be as many as 3,000 deserted medieval villages in England. <u>Grid references</u> are given, where known.

Note that in many cases English settlements are listed under the relevant <u>historical county</u>, rather than the <u>modern administrative unit</u>.



# LOST VILLAGES IN THE UNITED KINGDOM

FORGOTTEN MANORIAL TITLES RESEARCHED









# ENGLAND BEDFORDSHIRE

Stratton, near <u>Biggleswade<sup>[1]</sup></u>
Sheep Lane, between <u>Woburn</u> and <u>Leighton Buzzard<sup>[2]</sup></u>
Ruxox, near <u>Ampthill<sup>[3]</sup></u>
Kinwick, believed to be near <u>Sandy<sup>[4]</sup></u>
Elvedon, believed to be near <u>Pertenhall<sup>[5]</sup></u>

#### **BERKSHIRE**

Barcote, near <u>Littleworth</u>, <u>SU320979</u> (manor house survives) (now in Oxfordshire)

Beckett, near Shrivenham, SU246892 (manor house survives) (now in Oxfordshire)

Betterton, near <u>Lockinge</u>, <u>SU431868</u> (manor house survives) (now in Oxfordshire)

Bockhampton, near Lambourn, SU335782 (manor house survives)

Calcote, near <u>Hungerford</u> (near, <u>SU340698</u> (exact location unknown)

Carswell, near <u>Littleworth</u>, <u>SU325978</u> (now in Oxfordshire)

Clapcot, near <u>Brightwell</u>, <u>SU605916</u> (manor house survives)

Cruchfield, near <u>Bray</u>, <u>SU880740</u> (manor house survives)

East Compton, near <u>Compton</u>, <u>SU525796</u> (church survives)

Draycott, Longworth, SU400994 (now in Oxfordshire)


Eaton Hastings, SU260982 (church survives) (now in Oxfordshire)

Endloss Ditton, near Luton [clarification needed]

Fulscot, near <u>South Moreton</u>, <u>SU545888</u> (now in Oxfordshire)







#### **BERKSHIRE**

Henwick, near <u>Thatcham</u>, <u>SU498686</u> (manor house survives)

Hill End, near Wytham, SU466065 (now in Oxfordshire)

Hodcot, near West Ilsley, SU477818

Holt, near <u>Kintbury</u>, <u>SU401645</u> (manor house survives)

Langley, near <u>Hampstead Norreys</u>, <u>SU498766</u> (manor house survives)

Inglewood, near Kintbury, SU365666 (manor house survives)

Maidencourt, near East Garston, SU373760

Marlston, near <u>Bucklebury</u>, <u>SU529719</u> (manor house survives)

Newton, near <u>Buckland</u>, <u>SU360980</u> (manor house extant) (now in Oxfordshire)

Odstone, near Ashbury, SU271862 (now in Oxfordshire)

Purley Parva, near Purley, SU654769 (manor house extant)

Seacourt, near Wytham, SP486075 (good earthworks: road pattern discernible) (now in Oxfordshire)

Shalford, near <u>Brimpton</u>, <u>SU569648</u> (manor house extant)

Sheffield, near <u>Burghfield</u>, <u>SU653693</u>

East Shefford, SU391747 (manor house and church extant)

Shottesbrooke, SU842771 (manor house and church extant)

Southcote, near <u>Denchworth</u>, <u>SU375910</u> (manor house extant) (now in Oxfordshire)

Stroud, near <u>Cumnor</u>, <u>SU444075</u> (now in Oxfordshire)

Thrupp, near Radley, SU518973 (now in Oxfordshire)

Tubney, near Appleton, SP446010 (manor house extant) (now in Oxfordshire









**Lost Manorial Titles** Researched

# **BERKSHIRE**

Whatcombe, near <u>Fawley</u>,  $\bigcirc$  <u>SU393789</u>

Whitley, near <u>Cumnor</u>, <u>SP442053</u> (exact location unknown) (now in Oxfordshire)

Woolley, near <u>Chaddleworth</u>, <u>SU410800</u> (manor house extant)

Wyld Court, near Hampstead Norreys, SU543760<sup>[7]</sup>

#### **BUCKINGHAMSHIRE**

From Beresford's Lost Villages [8] except Old Wolverton.

Ackhampstead, near Frieth, SU807907 - no visible remains at the site

Addingrove, near Oakley, SP665113 Doddershall, near Kingswood Ekeney, near Emberton (Borough of Milton Keynes) Fleet Marston, west of Aylesbury Old Wolverton (Milton Keynes) [9][10]













# **CAMBRIDGESHIRE**

*Includes former villages whose sites were in <u>Huntingdonshire</u> until the <u>1974 county boundary changes</u>.* 

Botolph Bridge, near Orton Longueville

Whitwell, near Barton

Burghley, possibly under Burghley House<sup>[11]</sup>

Clopton, Cambridgeshire, near Croydon

Cratendune, near Ely

Houghton, Cambridgeshire (medieval village)

Howes

Little Thetford near Little Thetford<sup>[12]</sup>

Sawtry Judith, near Sawtry (community based around lost abbey)[13]

<u>Stonea Camp</u>, deserted Iron Age hill fort in hamlet of <u>Stonea</u> Washingley, near Folksworth<sup>[14]</sup>

#### **CHESHIRE**

**Tatton** 

# **CUMBRIA**

Mardale<sup>[15]</sup>
Snittlegarth











So many settlements have been lost to time. Old maps reveal lost villages and parishes where Manors once use to be located.

# **DERBYSHIRE**

Agden Side, near <u>Agden Reservoir</u>

<u>Alkmonton medieval settlement</u>, between <u>Uttoxeter</u> and <u>Derby</u>

<u>Ashopton</u>, submerged under Ladybower reservoir Cottons, near <u>Normanton</u>, <u>Derby</u>

<u>Derwent</u>, submerged under Ladybower reservoir <u>Hungry Bentley</u>, between Uttoxeter and Derby Phoside, near <u>Glossop</u>.

Toxall, near <u>Macclesfield<sup>[16]</sup></u>

#### **DEVON**

<u>Hallsands</u> - Village and beach. Hundatora, near <u>Hound Tor</u> (DMV. Now in the care of <u>English Heritage<sup>[17]</sup></u>)

Hutholes, Widecombe-in-the-Moor, Dartmoor.

New Quay (Devon) – A port on the <u>river Tamar</u> abandoned in the early 20th century.

Morwellham Quay – A port upstream from New Quay that was partially abandoned after the closure of most of the local mines in the early 20th century, now an open-air museum.

<u>Gawton</u> – A port on the <u>river Tamar</u> abandoned in the early 20th century.

# **DORSET**

<u>Tyneham</u> (taken over by the British Armed Forces during World War II)

Maryland, on Brownsea Island—The village was originally created to serve an unsuccessful pottery business. Its inhabitants were ultimately expelled by the island's owner.

Winterborne Farringdon









HIDDEN GEMS

Old Parish Records reveal a wealth of information

# **COUNTY DURHAM**

Carlbury, NZ217157 (mostly demolished in the late 1940s to make way for A67 road)

<u>Ulnaby</u>, <u>NZ226172</u> (abandoned in the 16th century)

# **GLOUCESTERSHIRE**

<u>Charlton</u> (demolished in the late 1940s to make way for an extension of <u>Filton Airfield</u>)

<u>Northwick</u>, near Blockley <u>Upper Ditchford</u>

#### **HEREFORDSHIRE**

Chilstone

Devereux

Edvin Ralph

Hampton Wafer

Hewland

**Hoarwithy** 

Holme Lacy

Kilpeck

Little Cowarne


Lower Bullingham[18]

Studmarsh[19]

Wacton

Wolferlow<sup>[20]</sup>









There is almost certainly a lost village in your area. I research lost villages and manors and often find lost manorial titles to bring alive again.

# **HERTFORDSHIRE**

Aldwick, SP892175

Alfledawich (Beauchamps), TL382314

Alswick, <u>TL376295</u>

Aspenden II, TL347288

Ayot St Lawrence, TL194169

Ayot St Peter, TL218150

Berkeden (Berkesdon Green), TL335276

Betlow, SP897172

Bordesden (Bozen Green), TL412272

Boxbury, TL274266
Bricewold

Brickendon, TL330105

Broadfield, TL325310

Broadmead, SP892175

Burston, <u>TL135037</u>

Caldecote, TL237385

Chaldean, TL423205

Chesfield, TL247278

Childwick, TL141107

Cockenach, TL396302

Cockhamsted, TL419253

Corney Bury, TL358307

Digswell, TL236149

Flaunden, TL009988

Flexmere, <u>TL168224</u>

<u>Gilston</u>, <u>TL440135</u>

Great Munden, TL355243

Gubblecote, SP905152









I provide a research service.

Please contact me if you would like a specific parish researched for manor or manorial waste ground etc.

#### **HERTFORDSHIRE**

Hainstone

Hanstead, TL143017

Hixham, <u>TL454268</u>

Hodenhoe, TL346334

Ichetone (Layston), TL370300

Kitts End, TL245984

Lewarewich (Leverage) near, TL435165

Libury (Stutereshele), TL345235

Mardley, <u>TL259185</u>

Maydencroft (Furnival Dinsley), TL182274

Minsden, <u>TL198246</u>

Miswell, <u>SP912120</u>

Moor Green, TL321266

Napsbury, TL165043

Nettleden II, TL015104

Newsells, TL386372

North Mymms, TL222045

Oxwich near Codicote
Oston

Pendley, SP944117

Plashes, TL382203

Queenhoo, TL278162

Quickswood, TL278328
Sapeham

Stagenhoe, TL186227

Stanstead Abbotts, TL399110

Stevenage, TL240262

Stivicesworde

Stocks, SP962133

Stonebury, TL384282

Temple Dinsley, <sup>™</sup> <u>TL182248</u>









Stephen Else
cozumelestateslimited@gmail.com
Research Seervices

#### **HERTFORDSHIRE**

<u>Thorley</u>, <u>TL476188</u>

Throcking, TL337303

Thundridge, TL368175

Tiscott, <u>SP883178</u>

Titburst (Theobald Street), TL180995

Wakeley, <u>TL342269</u>

Wandon, <u>TL132225</u>

Wellbury, TL142298
Welei (Wain Wood)

Wickham, <u>TL475230</u>

Windridge, TL125057

Wollenwick (Woolwicks), TL222253<sup>[21]</sup>

#### **KENT**

Buttdarts (over one of the larger marsh drains), TR071296

Dengemarsh, south of Lydd

<u>Dode</u> (Dowde), <u>TQ669638</u>, in <u>Luddesdowne</u> parish near <u>Gravesend</u>

Eastbridge, TR078319

Fairfield, TQ977270

Falconhurst, TR076344

Galloways, not marked on OS Map: ?TR 0017

Hampton-on-Sea, TR156679

Hope All Saints, <sup>♣</sup> TR049258

Midley, SW of Old Romney, TR016237

Orgarswick, NW of Dymchurch, TR090309

Paddlesworth, near <u>Snodland</u>, <u>TQ624681</u>

Shorne, TR049258









# **KENT**

Shuart, TR2688067886

Snave, TR015299

Stone Chapel near Ospringe

# **LANCASHIRE**

Fairhurst, lost hamlet near Parbold

Gambleside, abandoned in 1866

Greenbooth, abandoned and submerged village under a reservoir

#### **LEICESTERSHIRE**

Aldeby SK552987 Deserted Medieval Village in Enderby, now known as St Johns after its ruined parish church

Allhallows SK785361 Lost place in Redmile, recorded as Alhallowes in 1579[22]

Alton SK390148 Deserted Medieval Village in Ravenstone

Alwolton Lost place in Hoby, recorded in 1322 as Utteralwolton where Utter means outer or remote[23]

Ambion SK400003 Deserted Medieval Village in Sutton Cheney, reputedly abandoned at the time of the Battle of Bosworth

Andreskirk SK392222 Deserted Medieval Village in Breedon on the Hill, located to its west

Atterton SP353983 Deserted Medieval Village Baggrave SK697088 Deserted Medieval Village in Hungarton

Beacon Hill SK513146 Lost place in Woodhouse Eaves, site of an Iron Age hill fort, perhaps a lookout over the Soar valley for the Corieltauvi tribe

Beckingthorpe SK808394 Lost place in Bottesford, recorded as Beclintorp about 1300[22]

Berehill SK587046 Lost place in St Margaret's Field, recorded as le Berehil in 1260, it lay outside the East Gate of Leicester, forming part of the east suburb and subsequently was named the Haymarket<sup>[24]</sup>









cozumelestateslimited@gmail.com t: 0738 790 6941

#### **LEICESTERSHIRE**

Bescaby SK823623 Deserted Medieval Village

Bigging, Lost place in Leicester, recorded as le Bigginge in 1323, it was a group of buildings close to the abbey of St Mary de Pratis, perhaps near SK580062<sup>[24]</sup>

Bishop's Fee SK505051 Lost Place in St Margaret's Field Leicester, recorded as feodo Episcopi in 1336 and called The Suburb in Domesday, it was the property of the Bishop of Lincoln and included St Margaret's Field<sup>[24]</sup>

Bittesby Deserted Medieval Village, perhaps formed out of a larger, earlier parish centred on a former Romano-British settlement at Duninc Wicon that also included Ullesthorpe as an outlying settlement [25]

Bradgate SK535103 Deserted Medieval Village in <u>Newtown</u>
<u>Linford</u>, abandoned for the building of <u>Bradgate House</u>

Bradley SP823954 Lost place in Nevill Holt, recorded as
Bradel in the 12th century, and the site of an Augustinian
Priory from about 1200<sup>[26]</sup>

Brascote SK443025 Deserted Medieval Village in Newbold Verdon

Brentingby SK784198 Deserted Medieval Village

<u>Bromkinsthorpe</u> SK560040 Lost place in St Mary's Field Leicester, now Braunstone Gate

Brooksby SK670160 Deserted Medieval Village

Bulwarks, The SK405233 Lost place in Breedon on the Hill, site of an Iron Age hill fort, perhaps in the western border zone of the Corieltauvi tribe

Burrough Hill SK770120 Lost place in Burrough on the Hill, site of an Iron Age hill fort, perhaps the central place of the Corieltauvi tribe before the Roman invasion<sup>[27]</sup>

Burrowchurch SK835185 Lost place in Wymondham, located to its west<sup>[22]</sup>

Canby SK605170 Lost place in <u>Sileby</u> which gave its name to one of the three Sileby medieval great fields<sup>[23]</sup>







Medieval House and Manor Houses. Many have been lost to time.

#### **LEICESTERSHIRE**

Charleyston Lost place in Charley recorded in 1280[22]

Colby SK617090 Lost place in Thurmaston close to boundary with Humberstone<sup>[23]</sup>

Cold Newton SK716065 Deserted Medieval Village

Cotes de Val SP553887 Deserted Medieval Village in Gilmorton

Dishley SK513212 Deserted Medieval Village

Dodyngton Lost place in Rearsby, recorded about 1480[23]

Doveland SK560043 Lost place in St Mary's Field, Leicester, recorded about 1230[24]

Duninc Wicon SP495870 Lost place in Ullesthorpe, recorded in 962AD, possibly to be rendered as Dunna's wic (vicus), it was perhaps the site of a Romano British township located towards Watling Street<sup>[25]</sup>

Elmesthorpe SP460965 Deserted Medieval Village

Eye Kettleby SK734167 Deserted Medieval Village in Melton Mowbray

Foston SP604950 Deserted Medieval Village

Freake's Ground SK575054 Lost place in Leicester, recorded as Mr Freakes Land in 1625, it lay between the Groby and Fosse Roads, it became an extra-parochial area<sup>[24]</sup>

Frisby SK704020 Deserted Medieval Village between Billesdon and Gaulby

Frogmire SK581052 Lost place in Leicester, recorded as
Frogemere in 1196, it lay between two arms of the River
Soar outside the North Gate, it is now represented by Frog
Island<sup>[24]</sup>

Garendon SK502199 Deserted Medieval Village in Loughborough

Gillethorp or Godthorp SK770100 Lost place included in Domesday as Godtorp and as Gillethorp in the Leicestershire Survey of about 1130, it lay between Somerby and Newbold Saucey<sup>[27]</sup>









#### **LEICESTERSHIRE**

- Gilroes SK560065 Lost place in Leicester Frith, recorded as Gilleuro in 1322<sup>[24]</sup>
- (Goadby Marwood) SK780270 Lost site of a minor Romano-British settlement, a vicus, established alongside the Roman road from the Fosse Way at Six Hills towards the Ermine Street at Spitalgate, near Grantham in Lincolnshire.

  There is no evidence of its location within the parish or its name<sup>[27]</sup>
- Gopsall SK353064 Deserted Medieval Village in Twycross
- Great Stretton SK657005 Deserted Medieval Village, its parish church remains
- Hamilton SK645075 Deserted Medieval Village in Barkby Thorpe
- Hardwick Lost place in Bottesford, recorded about 1220 as
  Herdewic<sup>[22]</sup>
- Hardwick SP720970 Lost place in Shangton, recorded 1252 as Herdwyk<sup>[22]</sup>
- Hogston Lost place in <u>Sileby</u>, recorded in the 17th century as Hogston side<sup>[23]</sup>
- Holyoaks SP845957 Deserted Medieval Village in Stockerston
- Hothorpe SP669851 Lost place in Theddingworth, in the 18th century the home of the Lord of the Manor, which at the time of Domesday extended south of the River Welland into present day Northamptonshire where it now lies [26]
- Hungerton SP625985 Lost place in Wigston Magna, recorded about 1285 as Hungertonhill, not to be confused with *Hungarton*<sup>[22]</sup>
- Hygham Lost place in Wycomb and Chadwell, recorded in 1582, it gave its name to one of the parish medieval great fields<sup>[27]</sup>







Research Undertaken
Enquire for details

#### **LEICESTERSHIRE**

Ingarsby SK684055 Deserted Medieval Village in Hungarton, often called Old Ingarsby to differentiate it from modern New Ingarsby which lies to the north west of Houghton on the Hill<sup>[28]</sup>

<u>Keythorpe</u> SP765995 Deserted Medieval Village in Tugby Kilwardby SK354166 Lost place in Ashby de la Zouch, now represented by Kilwardby Street<sup>[22]</sup>

Knaptoft SP626895 Deserted Medieval Village, the remnants of the parish church remain

Knave Hill SP744943 Lost place in Stonton Wyville, a local name for Langton Caudle which is the site of an abandoned Saxon settlement pinpointed by archaeological excavation<sup>[26]</sup>

Leesthorpe SK792136 Deserted Medieval Village in Pickwell

Leroes Lost place in St Margaret's Field Leicester, recorded in 1346 as le Leywro<sup>[24]</sup>

Lilinge Lost place either between Ullesthorpe and Bitteswell or in Westrill and Starmore adjacent to Lilbourne Northamptonshire, it was included in Domesday in Guthlaxton Wapentake<sup>[25]</sup>

<u>Lindley</u> SP365958 Deserted Medieval Village in Higham on the Hill, now under the Motor Industry Research Association (MIRA) Proving Ground

Longton Lost place in Humberstone, recorded in 1612<sup>[23]</sup> Lowesby SK725078 Deserted Medieval Village

Lowton Lost place in Humberstone recorded about 1480<sup>231</sup>

Lubbesthorpe SK541011 Deserted Medieval Village

Luffnum Lost place in Humberstone, recorded about 1730, perhaps similar in origin to the place-name Luffenham in Rutland<sup>[23]</sup>









#### **LEICESTERSHIRE**

Manduessedum SP330968 Lost Place in Witherley, it was a Romano British settlement extending into Mancetter Warwickshire at the junction of Watling Street and the Roman road Fenn Lane from Leicester

(Medbourne) SP796929 Lost Romano-British town on the Roman road from Godmanchester to Leicester. The site remains unknown, no name survives for the town and Medbourne field names do not indicate its probable location<sup>[26]</sup>

Mirabel SP845957 Lost place in Stockerston, recorded as hermitagii de Mirabel in 1232, located close, and in opposition to the pagan centre at Holyoaks, it is now represented by Great and Little Merrible Woods<sup>[26]</sup>

Misterton SP556840 Deserted Medieval Village, the parish church, the minster of the place-name, remains<sup>[25]</sup>

Nafferton Lost place in Foston, recorded in 1619[25]

Naneby SK435025 Deserted Medieval Village in Cadeby

Netone Lost place included in Domesday in Gartree Wapentake

Newarke, The SK582041 Lost place in Leicester, recorded as le Newerk in 1361, it lay outside the town wall by the castle and was itself walled round<sup>[24]</sup>

Newbold Folville SK706120 Deserted Medieval Village in Ashby Folville

Newbold Saucey SK765090 Deserted Medieval Village in Owston

New Park of Bird's Nest, The SK560058 Lost place in Leicester Frith, recorded as Briddesnest in 1362, it is now represented by the New Parks suburb of the city<sup>[24]</sup>

Normandy Lost Place in St Margaret's Field Leicester, recorded in 1453<sup>[24]</sup>

Normanton Turville SP489995 Deserted Medieval Village







# **LEICESTERSHIRE**

North Marefield SK752088 Deserted Medieval Village, now often called Old Marefield

Noseley SP733987 Deserted Medieval Village

Othorpe SP771995 Deserted Medieval Village in Slawston

Quenby SK702065 Deserted Medieval Village in Hungarton

Ratae Corieltauvorum SK582045 Lost place replaced by

Leicester, it was the Romano British cantonal capital of the Corieltauvi (formerly known as Coritani) tribe whose previous centre was probably Burrough Hill in the county, and who named it Ratis before the Roman invasion. When, how and why Ratae/Ratis transformed into Legorensium by 787AD is unknown<sup>[24]</sup>

- Ringlethorpe SK776235 Deserted Medieval Village in Scalford, now the location of Goldsmith Grange
- St Clement SK581048 Lost place in Leicester, recorded in 1220, it was one of its medieval parishes and lay in the west quarter<sup>[24]</sup>
- St Leonard SK580055 Lost place in Leicester, recorded in 1220, it was one of its medieval parishes and lay over the North, or St Sunday's Bridge<sup>[24]</sup>
- St Mary in Arden SP741875 Lost Place in medieval Great Bowden, now Market Harborough, perhaps the original centre of an early parish that included both Great and Little Bowden, any link with the Forest of Arden Warwickshire is unproven<sup>[29]</sup>
- St Michael SK584049 Lost place in Leicester, recorded in 1220, it was one of its medieval parishes and lay in the north quarter<sup>[24]</sup>
- St Peter SK585047 Lost place in Leicester, recorded in 1200, it was one of its medieval parishes and lay in the north quarter<sup>[24]</sup>







https://gibbinsbrook.co.uk cozumelestateslimited@gmail.com 0738 790 6941

#### **LEICESTERSHIRE**

Sauvey SK786052 Lost place in Withcote, recorded as Salvee in 1229, was the location of Sauvey Castle<sup>[22]</sup> Shelthorpe SK545185 Deserted Medieval Village in Loughborough

Schirdiccotes Lost place in Thurmaston, recorded about 1320, a similar name to Shirtecoat in Great Bowden<sup>[26]</sup>

Schyrdaycotis Lost place in Newton Harcourt, recorded in the 14th century, a similar name to Shirtecoat in Great Bowden<sup>[26]</sup>

Shirtecoat SP740900 Lost place in Great Bowden, recorded about 1250, located in the medieval great North Field of the parish, perhaps meaning derelict cottages or summer shelters<sup>[26]</sup>

Schortecotes Lost place in Horninghold, recorded about 1300, perhaps a similar name to Shirtecoat in Great Bowden<sup>[26]</sup>

Shoby SK683203 Deserted Medieval Village


Shouldercoates Lost place in Twyford, although only recorded in 1826 and as such a possible echo of a medieval name, it may be similar in meaning to Shirtecoat in Great Bowden or to be interpreted as the cottages on the hill shoulder<sup>[26]</sup>

South Marefield SK746079 Lost place represented by modern Marefield, in Domesday it was included as alia Merdefelde to distinguish it from the now deserted North Marefield which was also called Old Marefield Stapleford SK813183 Deserted Medieval Village Staunton Harold SK379209 Deserted Medieval Village Stocking, The SK583078 Lost place in Beaumont Leys Leicester, recorded as le Stokkynge in 1352, now represented by the Stocking Farm suburb of the city[24]









StockFreeImages.com

In governi

# **LEICESTERSHIRE**

- Stormsworth SP583806 Deserted Medieval Village in Westrill and Starmore, the name has evolved into Starmore<sup>[25]</sup>
- Sysonby SK739190 Deserted Medieval Village in Melton Mowbray, traditionally where the River Eye became the River Wreake
- Tomley SP552795 Lost place in Catthorpe, recorded as

  Tomlowe in 1343, perhaps relating to a Tom Thumb type
  character and to be rendered as Hobgoblin's Mound<sup>[25]</sup>
- Toston SK800370 Lost place in Bottesford, recorded as Toxtonhyl in 1304, now represented by Toston Hill<sup>[22]</sup>
- Tripontium SP535795 Lost Place in Shawell, perhaps commemorating stream crossings at Dow Bridge SK542782 in Catthorpe and Bransford Bridge SK519822 in Cotesbach, the third crossing was at Caves Inn in Shawell, it was a Romano British settlement extending into Warwickshire on Roman Watling Street located at modern Caves Inn Farm<sup>[25]</sup>
- Venonis SK474888 Lost place at the meeting point of Claybrooke Magna and Parva and Sharnford, now represented by High Cross, it was a Romano British settlement extending into Warwickshire at the crossing point of the Roman Fosse Way and Watling Street, inhabited by the Corieltauvi who named it The Place of the Tribe (Venonis)<sup>[25]</sup>
- Vernemeton SK650250 Lost place in Willoughby on the Wolds Nottinghamshire, A Romano British settlement on Fosse Way whose territory extended into Old Dalby and Wymeswold, Horrou and Harrowefield in Wymeswold probably relate to the same sacred grove commemorated in the name Vernemeton<sup>[28]</sup>









# **LEICESTERSHIRE**

Welby SK725210 Deserted Medieval Village
Wellsborough SK365024 Deserted Medieval Village in Sibson

Westcotes SK570300 Lost place in St Mary's Field Leicester Westerby SP675925 Lost place incorporated with neighbouring Smeeton into Smeeton Westerby by 1279[26]

Weston Lost place in Beeby, recorded in 1601, gave its name to one of the Beeby great medieval fields which lay west of the boundary with Hungarton<sup>[23]</sup>

Weston SK303027 Deserted Medieval Village in Orton on the Hill, now the location of Moor Barns Farm

Westrill Lost place in Westrill and Starmore, recorded as Westerhyll in 1578, perhaps located at Gravel Hill SP580800<sup>[22]</sup>

Westthorpe Lost place in Bottesford, recorded as Westorp in 1249. Easthorpe is still a settlement in the parish<sup>[22]</sup>


Whatborough SK767060 Deserted Medieval Village

Whenham SK725238 Lost place in Ab Kettleby that gave its name to a field in the parish, it was probably sited close to Landyke Lane, the Roman road from the Fosse Way at Six Hills to Ermine Street near Grantham<sup>[27]</sup>


Whittington SP486083 Deserted Medieval Village in Ratby Willesley SK340146 Deserted Medieval Village Willows SK660180 Deserted Medieval Village in Ragdale Wistow SP644958 Deserted Medieval Village Withcote SK797059 Deserted Medieval Village

Woodcote SK354187 Deserted Medieval Village in Ashby de la Zouch

Wyfordby SK792189 Deserted Medieval Village [30]







#### LINCOLNSHIRE

Aunby, TF022146[31]

Avethorpe, Location unknown[32]

Banthorp near Greatford, TF062110[33] See Banthorpe Wood.

Casewick North East <u>Uffington</u>, <u>TF077090[34]</u> - The name survives in Casewick Hall.

<u>Casthorpe</u> near <u>Barrowby</u>, <u>SK869355</u> (East Casthorpe),

SK861357 (West Casthorpe)[36]

Beckfield, Kirmond le Mire, TF190927[37]

Birthorpe, Billingborough, TF105344<sup>[38]</sup>
Burreth, Lincolnshire<sup>[39]</sup>

Brauncewell, east of Modern Brauncewell, TF046524[40]

Bruer, TF008537<sup>[41]</sup> Controversially listed as DMV by Beresford & Hurst. [42]

Butyate, near Bardney TF134718[43]

Coates medieval settlement, near Stow

Cold Hanworth medieval settlement, at Cold Hanworth

<u>Crofton</u> <u>TF055402<sup>[44]</sup></u>

Dembleby Shrunken village TF038378[45]

Dunsby, east of Brauncewell TF039514<sup>[46]</sup> Note there is a surviving village of the same name in the south of the County.

Elsthorpe, near Edenham. TF055245[47]

Gainsthorpe, near <u>Kirton Lindsey</u>, SK955012 (One of the best-preserved DMV sites in Britain, now in the care of English Heritage<sup>[48][49]</sup>

Ganthorpe, Stoke Rochford. SK924291[50]

Goltho, TF114775[51]


*Graby* shrunken village west of <u>Dowsby</u>, <u>TF101297<sup>[52]</sup></u>

Hanby, TF027316<sup>[53]</sup>

Little Lavington, near Lenton, TF030310<sup>[54]</sup> Recorded as late as 1846.









#### **LINCOLNSHIRE**

*Newbo* near <u>Barrowby</u>, SK867382<sup>[55]</sup>

North Cadeby, TF271960

North Rauceby shrunken village, TF021463[56]

North Stoke, Stoke Rochford. SK916284[57]

*Orford*, south of Brookenby, TF198946[58]

Osgodby, South of Lenton, Lincolnshire, TF020280

The name is preserved in the farm at the location, and in the parish name.

Ouesby, Billingborough, TF105343[60]

*Ringsthorpe*, west of <u>Barkston</u>, <u>SK927414<sup>[61]</sup></u>

Ringstone, south of Rippingale, TF094270[62]

*Roxton*, south of Immingham. [63] TA 1668 1275

Sempringham shrunken village, TF105328[64]

Sapperton, Somewhere near Welbourn, [65] See also unnamed village near Welbourn, [66]

Scott Willoughby shrunken village TF052376<sup>[67]</sup>

Silkby near Silk Willoughby, TF047431[68]

Skinnand, SK941575<sup>[69]</sup> Shown on OS map

Southorpe, near Edenham. TF043248[70]

Sudwelle near Swayfield, SK986227[71][72]

Thorpe, Laythorpe and Burgh, location unknown, all associated with Kirkby la Thorpe [73][74][75][76]

Twyford south of Colsterworth, SK929229[77] Note: there is a similarly named surviving village at SK728103 - The name at Colsterworth is preserved in nearby woodland.

Waterton, SE857181

West Laughton, west of Laughton TF074311[78][79]

Wyham, TF277951

West Wykeham TF217885[80]

East Wykeham TF226882[81]

Wykeham (Nettleton) TF120972[82]







# **MIDDLESEX**

<u>Heathrow</u> (sometimes "Heath Row", demolished in the 1940s to allow construction of <u>London Heathrow Airport</u>)

#### **NORFOLK**

There are believed to be around 200 lost settlements in Norfolk. Many of these are deserted medieval villages.

# **NORTHAMPTONSHIRE**

Achurch

Althorp, SP678648

Appletree

Armston

Astwell

Astwick

Badsaddle, SP833730

Barford, SP853828

Boughton, SP901816

Braunston Cleves or Fawcliff, SP544682

Braunstonbury, SP533656

Brime

Brockhall

Burghley

Calme

Caswell


Canons Ashby, SP576507

Cotes









# **NORTHAMPTONSHIRE**



Coton, SP673717

Cotton, near Grendon, SP874610



Cotton Mill

Cotton Mallows

Chilcote, SP658747



Churchfield

Church Charwelton, SP544554



Doddington Thorpe, SP871656



Downtown, SP615801



Eaglethorpe

Eastern Neston

Edgcote

Elmington in Ashton

Elmington in Tansor

Elkington, SP626762



Falcutt



Fawsley, SP561566

Foscote

Faxton, SP784752



Field Burcote

Foxley

**Furtho** 

Glassthorpe, SP662617



Glendon, SP847814



**Great Purston** 

Hale









# **NORTHAMPTONSHIRE**

Holdenby, SP692675

Horton, SP821542

Hothorpe, SP667852

Kelmarsh, SP743794

Kingsthorpe

Kirby, SP925925

Kirby in Blakesley

Kirby in Gretton

Knuston, SP938662

Lilford

Little Creaton, SP712716

Little Newton, SP887833

Little Oxendon, SP733845

Lolham

Lower Catesby, SP515597

Mawsley, <u>SP805763</u>

Milton

Murcott, SP620677

Muscott, SP627633

Nether Catesby

Newbottle, SP777815

Newbottle in Harrington

Nobold, SP695821

Nobottle

Nunton









#### **NORTHAMPTONSHIRE**

Papley

Perio

Pipewell, SP839857

Potcote

Preston Deanery, SP787555

Onley, SP511707

Overstone, SP806657

Rushton Saint Peter, SP837827

Seawell

Sibberton

Silsworth, SP617707

Snorscomb, SP598561

Stanford, SP589788

Steane

Strixton, SP902617

Stuchbury

Sulby, <u>SP653816</u>

Thorpe, SP865630

Thorpe Lubenham

Thrupp, SP598650

Torpel

Trafford

Upper Catesby, SP528594


Upton

Walcot

Walton







# **NORTHAMPTONSHIRE**

<u>Winwick</u>, <u>SP627737</u>

Wolfhampcote, SP533656

Woodcroft

Wothorpe

Wythmail, SP842721[83][84]

# **NORTHUMBERLAND**

Anterchester, NT829337

Bockenfield, NZ181978

West Backworth, NZ294723

# **NOTTINGHAMSHIRE**

Adbolton, SK600384

Algarthorpe, SK555425

Annesley, SK504524

Babworth, SK685809

Beesthorpe, SK730605

Bilby, SK639832

Bingham, SK714397

Bolham, SK704826

Broadbusk, SK688480

Broxtowe, SK527427

Carburton, SK611733



Clowne, SK579737









# **NOTTINGHAMSHIRE**

Clumber, <u>SK627747</u>

Colston Basset, SK695338

Over Colwick, SK602390

Cratley or Crastell, SK666640

Dallington, SK778429

Danethorpe, SK842577

East Chilwell, SK540380

East Stoke, SK748501

Farworth, **SK629894** 

Flawford, SK593332

Fleecethorpe, SK629836

Gleadthorpe, SK592701

Greasley, SK489471

Grimston Hill, SK682658

Haughton, SK692730

Hempshill, SK525441

Hermeston, SK589884

Holbeck, SK658527

Holme Pierrepont, <sup>SK624393</sup> ■ SK624393

Horsepool, SK706478

Keighton, SK542382

Kilvington, SK801429

Kinoulton, SK662304

Knapthorpe, SK740588

Langford, SK822591

Little Gringley, SK734811

Meering, SK818655

Milnthorpe, SK578723

Moorhouse, SK753667









# **NOTTINGHAMSHIRE**

Morton in Babworth, <sup>♀</sup>SK677801

Morton in Lenton, <sup>SK547373</sup> SK547373

Nettleworth, SK549658
Newbold

Normanton, SK650747

Osberton, SK624800

Ossington, SK760650

Oswaldbeck, SK777855

Plumtree, SK632923

Rayton, SK615793

Rempstone, SK575245

Rufford, SK657641

Serlby, SK633895

South Wheatley, SK767856

Stanton-on-the-Wolds, SK631307

Sutton Passeys, SK530390

Swanston, <u>SK810750</u>

Thoresby,  $\bigcirc$  SK648712

Thorney, SK860726

Thorpe in the Glebe,  $\P$  SK607258

Tiln, SK703842

Wainscarre, SK615877

Wansley, SK461515

Warby, SK633324

Welham, SK727822

West Burton, SK798855


Whimpton Village, SK795740

Willoughby by Norwell, SK788632

Willoughby by Walesby, \$\square\$ \$\script{SK689708}\$







Medieval Manuscripts

Court Rolls

Manorial Rolls

Deeds

# **NOTTINGHAMSHIRE**

Winkerfield, SK630606

Wiverton, SK715365

Woodcoates, <sup>SK780718</sup>

Woolsthorpe, SK655464

#### **OXFORDSHIRE**

Asterleigh, southwest of Kiddington, SP399223[86]

Brookend, northwest of Chastleton, SP240311[87]

Clare, northwest of Pyrton, SU674984[88]

Ditchley, south of Enstone, SP390212

Dornford, northeast of Wootton, SP449205[89]

Hordley, southeast of Wootton, SP447192[89]

Nether Chalford, southeast of Old Chalford, SP348258

Rycote, or Rycote Magna, southwest of Thame, SP667047

Shelswell, west of Newton Purcell, SP611309[90]

Tusmore, south of Brackley, SP562309[91]

Wheatfield, south of Tetsworth, SU689992

Widford, west of Swinbrook, SP272120

Willaston, east of Hethe, SP602297

# **RUTLAND**

Alsthope, east of Oakham

Exton shrunken village, SK921110<sup>[92]</sup>

Hardwick, SK965122<sup>[93]</sup> - Site of the Battle of Losecote Field

Horn, SK952117[94][95]









#### **RUTLAND**

Martinsthorpe, south of Oakham, SK866044

Pickworth shrunken village, SK992138<sup>[97]</sup>

#### **SHROPSHIRE**

<u>Upton Cressett medieval settlement, at Upton</u> Cressett

#### **SOMERSET**

Clicket, a small village abandoned by 1891.

Moreton, abandoned in the early 1950s to allow the creation of Chew Valley Lake reservoir.

Nether Adber, medieval settlement predating current village of Marston Magna.

# **SUFFOLK**

Akethorpe, now part of Lowestoft

<u>Alnesbourne</u> in Hallowtree parish south-east of <u>Ipswich</u>

Alston St. John[98]

Chilton, east of Sudbury

Croscroft, near <u>Sotterley</u> in <u>Wangford Hundred</u> Dunningworth<sup>[98]</sup>

<u>Dunwich</u> TM475705, a significant medieval town 9 miles (14 km) south of <u>Southwold</u>, now largely lost to <u>coastal erosion</u>: the western fringes survive







Specialist Research Service provided
WhatsApp 0759 452 6890

# **SUFFOLK**

Easton Bavents, lost to coastal erosion

Fakenham Parva<sup>[98]</sup>

Little Redisham, emparked with the parish combined with Ringsfield in 1627

Monks Risbridge, between Stradishall and Barnardiston

Manton, also known as Manetuna (named in the Domesday Book along with the entry for Kettlebaston)

<u>Slaughden</u>, lost to coastal erosion

Sotterley, suspected emparked village

Wordwell

Worlingham Parva, near <u>North Cove</u>. At the Domesday survey probably part of <u>Worlingham</u>

#### **SURREY**

<u>Cuddington</u> (demolished to allow construction of <u>Nonsuch Palace</u>; now lies under <u>Nonsuch Park</u>)

Gatton

# **SUSSEX**

Apuldram SU838033

Balmer <u>TQ360100</u>


Balsdean TQ378040

Barpham TQ070093

Binderton SU847107

Burton SU968176







# **SUSSEX**

Charlton SZ880972

Cudlow <u>TQ024005</u>

East Itchenor SZ796996

Erringham TQ207078

Ford TQ003037

Hangleton TQ272078

Heene (in Worthing) TQ138027

Kingston Buci TQ236053

Lordington SU781098

Lowfield Heath (in Surrey until 1974;

Manxey <u>TQ651070</u>

Monkton SU824150

Northeye TQ681070

Old Shoreham TQ21400575

Pangdean TQ294116

Pende TQ1803

Perching TQ242103

Poyningstown or Chingting TV504986

Southerham TQ429093

South Heighton TQ451030


Stanmer <u>TQ21400575</u>

Streethill TQ357122

Sutton <u>TQ428034</u>

The Lydds TQ428034

Tidemills TQ460002









#### **WARWICKSHIRE**

<u>Cestersover</u> TL259185
Stretton Baskerville

# **WILTSHIRE**

East Stowell, <u>Wilcot</u> – abandoned in 19th century; a farm remains<sup>[100]</sup>

<u>Imber</u> – commandeered for military use in 1943

Marten, Grafton – deserted medieval village [101]

Old Sarum – replaced by Salisbury from 13th century

Shaw, West Overton – deserted medieval village [102]

Sheldon, <u>Chippenham Without</u> – deserted medieval village<sup>[103]</sup>

<u>Snap</u>, near <u>Aldbourne</u> – abandoned in early 20th century

<u>Witherington</u>, Downton – abandoned in 15th century; a farm remains [104]

Wyck, near Tisbury – deserted in 14th century

# WORCESTERSHIRE

Elmley Lovett

Grafton Flyford

Rock moated site and medieval village, at Rock



#### **YORKSHIRE**

Argam, in the East Riding of Yorkshire

Easington (in the Forest of Bowland)

East Tanfield, near Ripon

Henderskelfe, near Castle Howard[105]

High Worsall, near Yarm

Howgrave, near Ripon

Newsham, near Bempton

Skipsea DMV, near Skipsea

Stainsby, near Thornaby


Wharram Percy DMV, near Malton, SE859645

[106] (One of the best-preserved DMV sites in Britain, now in the care of English Heritage[107][108])

pence by the year of MA Also the Offill of he Collecter of the Rents of our Tolls of a some BOWLAND aforeacid with its rights members and opportunances in our countries of Eanwaster and Jok or in withing of them parcel of our ancient Duchy aforeacid of Malays Pastures Earles Tenuments Francaice And all our sussenages estill Perms Earles Tenuments Francaice Annies of Coals Reduigs Pastures Firthways Richards Francaice Annies of Coals Reduigs Pastures Firthways Richards Santing Rents and tweedearnuments with their and every of their opportunances in Bowland Eathgrape Radham and the Fourt of Countries of Eathgrape Radham and the Fourt of Bolland Hawith Condition of the Earle of Out Point of Bowland aforeacid office of Collecter of the Earle of our Point of Bowland aforeacid in any manner of the Contribution of Bowland aforeacid in any manner of the Contribution of the Contribution of the Contribution of the Contribution of Contribution of Bowland aforeacid in any manner of the Contribution of the Contribution of the Contribution of Contribut







# SCOTLAND ABERDEENSHIRE

<u>Forvie</u>, settlement abandoned due to encroaching sand-dunes

<u>Kincardine</u>, formerly the county town of Kincardineshire

<u>Rattray</u>, <u>Aberdeenshire</u>, settlement abandoned due to encroaching sand-dunes

#### **BERWICKSHIRE**

#### Bassendean, Scottish Borders

<u>Duns</u>, Modern town 1 km away from the original burgh which was destroyed by the English three times in the 16th century<sup>[109]</sup>

<u>Langton</u>, original village cleared to make way for parkland and replaced by the modern Gavinton

# **CAITHNESS**

#### Badbea

# **EAST AYRESHIRE**

#### Glenbuck



#### **EAST LOTHIAN**

East Barns, **Dunbar** 

<u>Tyninghame</u>, original village cleared to make way for parkland in 1761. New village lies to the west.

Yester or *Bothans*, original village replaced to the North in the 18th century by the planned village of Gifford<sup>[110]</sup>

#### **FIFE**

Binnend
Lassodie[111]

# **HIGHLAND**

Boreraig, Isle of Skye. Clearance village

# **LANARKSHIRE**

Bothwellhaugh, inundated under Strathclyde Loch

# **MORAY**

Findhorn, original settlement lost to inundation

#### **NA H-EILEANAN SIAR**

St. Kilda, forced evacuation in the early 20th century





#### Medieval Deeds

must yellow and more from the reference from the field of the property to from a fine for four mentals and the property mere and the property of t

Most manuscripts and deed were written in Latin

#### **PEEBLESSHIRE**

<u>Hawkshaw, Scottish Borders</u> Pitmiddle

#### **PERTHSHIRE**

#### Pitmiddle

#### ROXBURGHSHIRE

Old Jedward, House near site, 4 miles (6.4 km) south of Jedburgh

<u>Riccarton Junction</u>, abandoned following the closure of the Waverley Route

Roxburgh, Substantial settlement founded by David I as one of his first Royal Burghs, acted as *de facto* capital of Scotland, and destroyed repeatedly during the Wars of Scottish Independence. The Royal Burgh was finally abandoned in the late 15th century. [112][113]

Rutherford, Farm now on site, 4 miles (6.4 km) east of <u>St Boswells</u>





**Manorial Rolls** 



Manorial Rolls can be found on the national Archives records, Manorial Rolls held at the House of Lords and parish Records, County Records.

# WALES ANGLESEY

Nant Mawr, <u>Llaneugrad</u> Bodgynddelw, <u>Llaneugrad</u>, Farmhouse still exists by modern name 'Bodgynda'.

# **POWYS**

**Dylife** 

<u>Llanwddyn</u>, submerged by the <u>Lake</u> <u>Vyrnwy</u> reservoir

# **MONMOUTHSHIRE**

St. Brides Netherwent

**Penterry** 

Runston

St Pierre, Monmouthshire

Trellech

# **NEATH PORT TALBOT**

<u>Groes</u>, demolished to make way for the <u>M4 motor-way</u>



# Manorial Court Rolls were in Latin until the 18th Century.


In reaping 4 acres wheat, ½ acre rye, ½ acre barley, 2½ acres peas and vetches, 3½ acres oats of the tenement which was John Schutte's by piece-work 3s 7d, price of each of 10 acres 4d, price of one ½ acre barley 3d.

WAM 27300: manorial account roll for 1306/07

And for 1 steer arising as heriot, for Richard ate Hegge. And for ½ young heifer as heriot for Adam Hobekok. And for 2 ewes after lambing and before shearing of heriot viz 1 for Cecil Gardner and 1 for Charles le Catter'.

WAM 27322: manorial account roll for 1348/49






# NORTHERN IRELAND ANTRIM


Galboly Village

# References

- "eng-h.gov.uk". 4.20.28 Stratton, Biggleswade, Bedfordshire, deserted medieval village. Archived from the original on 6 January 2009. Retrieved 19 March 2010.
- 2. Bedford Borough Council and Central Bedfordshire Council. "Sheep Lane <u>Timeline Digitised Resources The Virtual Library"</u>. Virtual-library.culturalservices.net. Retrieved 2018-10-17.
- 3.^ "British History".
- 4. "BedsArchives". Archived from the original on 2012-10-16.
- 5. <u>"BedsArchives"</u>. Archived from the original on 2012-02-13.
- Page, W.H.; <u>Ditchfield, P.H.</u>, eds. (1924). A History of the County of Berkshire, Volume 4. <u>Victoria County History</u>. pp. 421–423.
- 7. "Berkshire History". Berkshire History. Retrieved 2010-11-19.
- 8. \* "Beresford's Lost Villages, Buckinghamshire chapter".
- 9. Buckinghamshire Historical Service plaque on site.
- 10<sup>^</sup> <u>"Parishes: Wolverton British History Online"</u>. British-history.ac.uk. Retrieved 27 June 2019.
- 11<sup>^</sup> "National Monument record for DMV of Burghley, Stamford".
- 12. Spedding (1983) Cambridgeshire Historic Environment Record Medieval settlement remains, Little Thetford
- 13. The National Gazetteer of Great Britain and Ireland 1868 (GENUKI)
- 14.^ Jump up to: <sup>a</sup> <u>b</u> <u>Lost villages of Cambridgeshire</u>, cambridgeshire-community.org.uk
- 15. The "lost village" of Mardale". BBC. November 2003. Retrieved 2009-09-
- 16<sup>^</sup> "District map of the Ambergate, Nottingham & Boston, and Eastern Junction Railway, with extension and branches." Late 19th century. <u>Lincolnshire Archives</u> ref: 4 GL/5/6. Acc. Number: 2008/35.
- 17. "Hound Tor DMV". English Heritage. Retrieved 2010-11-19.
- 18. <u>Historic England. "Lower Bullingham deserted medieval village</u> (1005320)". <u>National Heritage List for England</u>. Retrieved 4 July 2017.
- 19. <u>"Lost medieval village of Studmarsh"</u>. Archived from the original on 2012-09-15. Retrieved 2013-03-19.
- 20. <u>"Herefordshire Through Time Deserted villag-es"</u>. www.herefordshire.gov.uk. Archived from <u>the original</u> on 3 November 2011. Retrieved 13 January 2022.
- 21. K. Rutherford Davis, *The Deserted Medieval Villages Of Hertfordshire*, 2nd Ed 1982 ISBN 0-901354-23-6
- 23.^ Jump up to: <sup>a b c d e f a b i</sup> Cox B, The Place-names of Leicestershire Part 3
  East Goscote Hundred, Nottingham, 2004








- 27.^ Jump up to: 2 2 2 2 Cox B, The Place-names of Leicestershire Part 2 Framland Hundred, Nottingham, 2002
- 28.^ Jump up to: <sup>a</sup> The Place-names of Leicestershire Part 3 East Goscote Hundred, Nottingham, 2004
- 29. A Jones G, Saints in the Landscape, Stroud, 2007
- 30. Ed Hurst JG and Beresford MW, Provisional List of Deserted Medieval Villages in Leicestershire, in Transactions of the Leicestershire Archaeological Society Vol 39, Leicester, 1964
- 31. <u>"National Monument Record for the DMV at Aunby"</u>. and <u>"related record</u> 32.for the church".
- 33. National Monument record for Avethorpe, Lincolnshire".
- 34. "National Monument record for Banthorp, Lincolnshire".
- 35. "National Monument Record for the DMV at Casewick, Lincolnshire".
- 36. "National Monument Record for the DMV at East Casthorpe, Lincolnshire".
- 37. \* "National Monument Record for the DMV at West Casthorpe, Lincolnshire".
- 38. National Monument record for Beckfield, Lincolnshire".
- 39. \* "National Monument record for Birthorpe, Lincolnshire".
- 40. Pastscape Detailed Result: BURRETH". Pastscape.org.uk. Retrieved 27 June 2019.
- 41. <u>Historic England</u>. "Brauncewell (349314)". Research records (formerly PastScape). Retrieved 15 April 2018.
- 42. "National Monument record for Temple Bruer, Lincolnshire".
- 43. <u>Beresford, M.W.; Hurst, J.G.</u>, eds. (1971). <u>Deserted Medieval Villages:</u> <u>Studies</u>. Woking: <u>Lutterworth Press</u>. <u>ISBN</u> 0-7188-1373-1.
- 44. <u>Historic England.</u> "Butyate (351591)". Research records (formerly Past-Scape). Retrieved 15 April 2018.
- 45. <u>Historic England</u>. "Crofton (348963)". Research records (formerly Past-Scape). Retrieved 15 April 2018.
- 46. <u>Historic England. "Dembleby (348675)"</u>. Research records (formerly Past-Scape). Retrieved 15 April 2018.
- 47. <u>historic England</u>. <u>"Dunsby (349303)"</u>. Research records (formerly Past-Scape). Retrieved 15 April 2018.
- 48. "National Monument record for Elsthorpe, Lincolnshire".
- 49. "Gainsthorpe Medieval Village". English Heritage. Retrieved 2010-11-19.
- 50. "Lost Village Sites of Lincolnshire". Diplomate.freeserve.co.uk. Archived from the original on 2011-05-15. Retrieved 2010-11-19.
- 51. \* "National Monument Record for Ganthorpe, Lincolnshire".
- 52. "National Monument Record for the DMV at Goltho, Lincolnshire". Archived from the original on 2012-07-12.
- 53. "National Monument Record for the shrunken village at Graby, Lincolnshire". Archived from the original on 2012-07-22.
- 54. "National Monument Record for DMV at Hanby, Lincolnshire".
- 55. \* "National Monument Record for Little Lavington, Lincolnshire".
- 56. National Monument Record for DMV at Newbo, Lincolnshire".
- 57. "National Monument Record for shrunken village at North Rauceby, Lincolnshire".
- 58. \* "National Monument Record for North Stoke".
- 59. \* "National Monument record for Orford, Lincolnshire".
- 60. \*\* "National Monument record for Osgodby, Lincolnshire".
- 61. Mational Monument record for Ouseby, Lincolnshire.
- 62. National Monument Record for DMV at Ringsthorpe, Lincolnshire".
- 63. National Monument Record for DMV at Ringstone, Lincolnshire".
- 64. <u>A Historic England. "ROXTON (80462)"</u>. Research records (formerly Past-Scape). Retrieved 24 July 2015.
- 65. National Monument Record for DMV Sempringham, Lincolnshire".
- 66. National Monument record for Sapperton, Lincolnshire".
- 67. <u>"National Monument record for un-named village near Welbourn, Lincoln-shire".</u>

#### Medieval Court Barons







WhatsApp 0759 452 6890

- 68. \*\* "National Monument record for Silkby, Lincolnshire".
- 69. \*\* "National Monument record for Skinnand, Lincolnshire".
- 70. National Monument record for Southorpe, Lincolnshire".
- 71. <u>Beresford, M.W.</u>; Hurst, J.G., eds. (1971). <u>Deserted Medieval Villages:</u> <u>Studies</u>. Woking: <u>Lutterworth Press</u>. p. 195. <u>ISBN 0-7188-1373-1</u>.
- 72. National Monument Record for Sudwelle".
- 73. "Historian David Roffe's page on Burg, Lincolnshire".
- 74. National Monument Record for first DMV found at Kirkby la Thorpe, Lincolnshire".
- 75. National Monument Record for second DMV found at Kirkby la Thorpe, Lincolnshire".
- 76. National Monument Record for third DMV found at Kirkby la Thorpe, Lincolnshire".
- 77. ^ "National Monument Record for Twyford".
- 78. National Monument Record for West Laughton, Lincolnshire".
- 79. National Monument Record for additional settlement at Laughton, Lincolnshire".
- 80.^ "National Monument Record for West Wykeham, Lincolnshire".
- 81. \*\* "National Monument Record for East Wykeham, Lincolnshire".
- 82. National Monument Record for Wykeham, Lincolnshire".
- 83. An Inventory of Archaeological Sites in North West Northamptonshire, ISBN 0-11-700900-8
- 84. Annual Inventory of Archaeological Sites in Central Northamptonshire ISBN 0-11-700842-7
- 85. <u>"Lost Village Sites of Nottinghamshire"</u>. Diplomate.freeserve.co.uk. Archived from the original on 2010-09-12. Retrieved 2010-11-19.
- 86. Emery, Frank (1974). The Oxfordshire Landscape. The Making of the English Landscape. London: Hodder & Stoughton. pp. 101–102. ISBN 0-340-04301-6.
- 87. Emery, Frank (1974). The Oxfordshire Landscape. The Making of the English Landscape. London: Hodder & Stoughton. pp. 100–101. ISBN 0-340-04301-6.
- 88. Emery, Frank (1974). The Oxfordshire Landscape. The Making of the English Landscape. London: Hodder & Stoughton. pp. 106–107. ISBN 0-340-04301-6.
- 89.^ Jump up to: \*\* Emery, Frank (1974). The Oxfordshire Landscape. The Making of the English Landscape. London: Hodder & Stoughton. p. 121. ISBN 0-340-04301-6.
- 90. <u>Lobel, Mary D</u>, ed. (1959). A History of the County of Oxford: Volume 6. <u>Victoria County History</u>. pp. 285–289.
- 91. <u>Lobel, Mary D</u>, ed. (1959). A History of the County of Oxford: Volume 6. <u>Victoria County History</u>. pp. 333–338.
- 92. <u>National Monument record for shrunken village Exton, Rutland</u>. Archived from the original on 2012-07-17.
- 93. <u>"National Monument record for DMV Hardwick, Rutland"</u>. Archived from the original on 2012-07-12.
- 94. <u>"National Monument record for DMV Horn, Rutland"</u>. Archived from the <u>original</u> on 2012-07-19.
- 95. Page, W.H., ed. (1935). "Parishes: Horn". History of the County of Rutland, Volume 2. Victoria County History. pp. 138–140.
- 96. <u>"National Monument record for Ingthorpe, Rutland"</u>. Archived from the original on 2012-07-12.
- 97. National Monument record for shrunken village Pickworth, Rutland. Archived from the original on 2012-07-24.
- 98.^ Jump up to: <sup>a b c</sup> Bailey.M (2007) *Medieval Suffolk: An Economic and Social History, 1200-1500* Woodbridge: The Boydwell Press. <u>Available online</u>, retrieved 2015-10-31.
- 99. Charlwood and Horley Act 1974 (c.11)". Text of the Charlwood and Horley Act 1974. OPSI (Office of Public Sector Information). 8 February 1974. Retrieved 30 December 2008.







- 100. <u>"Victoria County History Wiltshire Vol 10 pp190-204 Parishes: Wilcot"</u>. British History Online. University of London. Retrieved 19 January 2020.
- 101. Historic England. Marten deserted medieval village and moated site (1013104). National Heritage List for England. Retrieved 19 January 2020.
- 102. <u>\* "West Overton"</u>. Wiltshire Community History. Wiltshire Council. Retrieved 19 January 2020.
- 103. Historic England. "Medieval settlement of Sheldon (1018428)". National Heritage List for England. Retrieved 19 January 2020.
- 104. Baggs, A.P.; Crittall, Elizabeth; Freeman, Jane; Stevenson, Janet H (1987). Crowley, D.A. (ed.). "Victoria County History – Wiltshire – Vol 11 pp19-77 – Parishes: Downton". British History Online. University of London. Retrieved 19 January 2020.
- 105. <u>"Time Team Castle Howard"</u>. Channel4.com. 2003-03-16. Retrieved 2010-11-19.
- 106. <u>\* "Wharram Percy The Lost Medieval Village"</u>. Loki.stockton.edu. Archived from the original on 2001-11-24. Retrieved 2010-11-19.
- 107. \* "English Heritage". English-heritage.org.uk. Retrieved 27 June 2019.
- 108. <u>"Lost Village Sites of Yorkshire"</u>. Diplomate.freeserve.co.uk. Archived from the original on 2011-05-15. Retrieved 2010-11-19.
- 109. Duns, General canmore.rcahms.gov.uk
- 110. Bothans, Yester House canmore.rcahms.gov.uk
- 111. <u>"The Lost Village of Lassodie Dunfermline Historical Society"</u>. Dunfermlinehistsoc.org.uk. Retrieved 27 June 2019.
- 112. <u>A "Time Team Roxburgh"</u>. Channel4.com. 2004-03-21. Retrieved 2010-11-19.
- 113. "Roxburgh Canmore". Canmore.org.uk. Retrieved 27 June 2019.



# MANORIAL TITLES AVAILABLE LORD OF THE MANOR

MANOR OF SPAXTON (Somerset)

◆ MANOR OF LYMINGE (Kent)

♦ MANOR OF RIPPLE (Kent)

◆ MANOR OF SIBETON (Kent)

◆ MANOR OF ELMSTEAD (Kent)

◆ MANOR OF CLAYPITS (Kent)



When you purchase a title you will be introduced as a member of the Manorial Society of Great Britain. Your title will also be registered on 'The Gazette' Government platform and database

# Lord of the Manor Titles Available

- ◆ FULL TITLE TRANSFERRED BY A DEED OF CONVEYANCE
- FULL HISTORY, ALL DETAILED IN AN ILLUSTRATED Ebook with references to the National Archives, Manorial Rolls, Parish Records, Country Records and much more and supplied on a USB flash drive. A considerable amount of historical information.
- ◆ FULL LINEAGE OF HOLDERS FROM WHEN THE TITLE WAS CREATED with references.
- ◆ A STATEMENT OF TRUTH TO THE INDEPTH RESEARCH
- ◆ A STATUTORY DECLARATION OF THE LEGAL LINEAGE OF HOLDERS.
- ◆ A WEBSITE IN THE NAME OF THE TITLE
- ◆ HELP WITH CREATING YOUR OWN FACEBOOK PAGE, TWITTER PAGE, FLICKR PAGE AND PINTEREST PAGE.
- ♦ HELP WITH MARKETING YOUR TITLE AND CREATING A Wiki Pages - https://en.everybodywiki.com/lord\_of\_the\_Manor\_of\_ the title name
- ♦ A MANORIAL SOCIETY LETTERS PATENT OF YOUR TITLE
- ◆ YOUR OWN STATUTORY DECLARATION GIVING YOU THE LEGAL RIGHT TO USE YOUR TITLE NAME ON ALL OFFICIAL DOCUMENTS including your driving licence and passport.
- These are genuine titles and are priced between £1,750 and £2,250

Telephone: Steve - 0738 790 6941

With all these titles the family line of inheritance has been traced using various research tools including the National Archives, Parish Records, Births and Deaths Records, Manorial Records, Peerage Records etc. With these titles, records had been lost after a certain date. This invariably means that 'holders' after a certain date, did not bother to register their title. This therefore, entails a considerable amount of research to find the family line. No other company supplies 'Genuine' titles with so much traceable and referenced history.

It is rare for a title to have the full lineage of manorial records up to today date. Those titles command prices of anything from £5,000 upwards.

The titles I provide you will find are the very best around for their research and history and the prices.

# Become a Lord of the Manor

WhatsApp: 0759 452 6890

Email: officialmanorialtitleregister@gmail.com

https://www.gibbinsbrook.co.uk

https://www.manorialtitleregister.co.uk

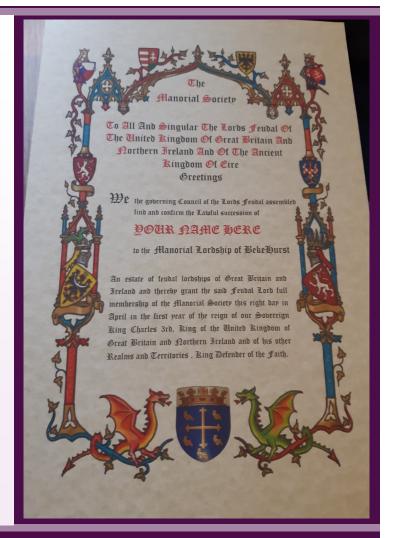
A 10% deposit will secure any title.

Titles comes with legal documents including a Deed of Conveyance and a formal letter on the headed paper of the Manorial Title Register which will enable you to place your title on official documents such as bank cards, driving licence and passport.

I also provide a confidential research service.

Please enquire for further details.

WhatsApp: 0759 452 6890



Lost Settlements in the United Kingdom

# MANORIAL TITLE REGISTER LIMITED

Ingles Manor, Castle Hill Avenue, Folkestone. Kent. CT20 2RD

Email: officialmanorialtitleregister@gmail.com

WhatsApp: 0759 452 6890